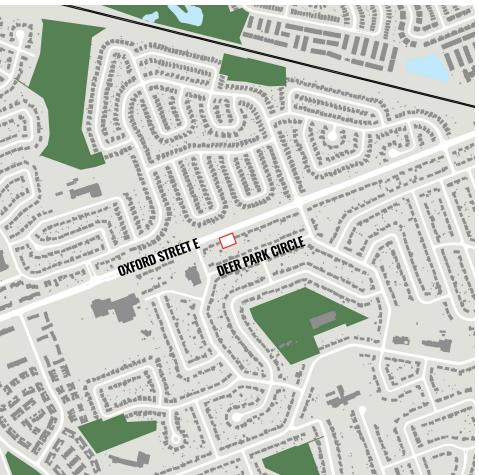


Lot Boundary Disclaimer: Site dimensions have been assumed based on data provided by the City of London. Siv-ik planning and design inc. makes no warranties or guarantees regarding the accuracy of the lot boundaries.

CONCEPT PLAN

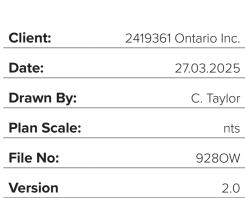
PROJECT SITE928 and 934 Oxford Street West




R1-10/R8-4(0)

Regulations	Required (R8-4)	Propose
Permitted Uses:	Subsection 12.2	Apartment Buildir
Lot Area:	1000m² (min)	2,090.3r
Lot Frontage:	30.0m (min)	45.7
	6.0 metres plus 1.0 metre per 10.0 metres of main building height or fraction thereof above the first 3.0 metres	
Front Yard Depth:	7.0m (min)	*1.7
Interior Side Yard	1.2 metres per 3.0 metres of main building height or fraction thereof above 3.0 metres, but in no case less than 4.5 metres	*2 Am huo
Depth:	4.8m (min)	*2.4m (we: 10.9m (ea:
	1.2 metres per 3.0 metres of main building height or fraction thereof above 3.0 metres, but in no case less than 4.5 metres	
Rear Yard Depth:	4.8m (min)	21.7
Landscape OS:	30% (min)	36.4
Lot Coverage:	40% (max)	24.4
Height:	13.0m (max)	12.5
Density:	75uph (max)	*115up
Parking:	0.5 spaces/unit 12 spaces (min)	0.8 spaces/ur 20 space

* - Requires Special Provision







Contact Us www.siv-ik.ca info@siv-ik.ca 226.273.0907

PYRIGHT NOTICE

Copyright © 2025 by [siv-ik] planning and design inc. The information contained in this document is the intellectual property of [siv-ik]. Reproduction of any portion of this document or use of the intellectual ideas contained within it for any other purpose is prohibited without the written consent of [siv-ik].